Town of Barnstable



Planning and Development Department

Elizabeth Jenkins, Director

Staff Report

Special Permit No. 2020-02 – Atsalis/HMI Parking Services 240-24.1.9.B(1) - Parking facilities within the WP Overlay District

To allow for the parking of up to thirty (30) cars on the property at 110 Ridgewood

Date: June 20, 2020, Updated June 22, 2020

To: Planning Board

From: Planning & Development Staff

Applicant: Monika I. Atsalis and/or HMI Parking Services, LLC,

170 Toby Way, W Hyannisport, MA 02672

Property Address: 110 Ridgewood Avenue, Hyannis, MA

Assessor's Map/Parcel: 328/215

Zoning: TD – Transportation Hub District, WP – Well Protection Overlay District

Filed: May 27, 2020 Hearing: June 22, 2020

Copy of Public Notice

Monika I. Atsalis and/or HMI Parking Services, LLC, seek a Special Permit pursuant to Section 240-24.1.9.B(1) - Parking facilities within the WP Overlay District to allow for the parking of up to thirty (30) cars on the property at 110 Ridgewood. The subject property is addressed 110 Ridgewood Avenue, Hyannis, MA and is shown on Assessor's Map 328 as Parcel 215. The subject property in the TD – Transportation Hub District and the WP – Well Protection Overlay District.

Background

Monika I. Atsalis and/or HMI Parking Services, LLC are seeking a special permit to allow for the parking of up to thirty (30) cars on the property at 110 Ridgewood.

The subject property is located on the east side of Ridgewood Avenue, adjacent to the Hyannis Transportation Center. According to the Assessor's records, the 1.72-acre lot includes one building - an 18,000 sf warehouse built in 1975.

The property is owned by the 100 Ridgewood-Elliott Nominee Trust. The application includes a Letter of Authorization from Charles Buckler, trustee of the 100 Ridgewood-Elliott Nominee Trust, allowing Monika I. Atsalis and/or HMI Parking Services to apply for a special permit.

The Applicant has leased the property as part of a car parking business for approximately the last fourteen years. Last year, it was determined that zoning relief was necessary to allow the use of this property as a parking facility. While parking facilities outside of the Well Protection Overlay District (WP) are permitted in the Transportation Hub District as-of-right, parking facilities within of the WP District are only allowed by Special Permit. No physical development is proposed with this application. The subject property is regularly used by Buckler Towing.

Proposal & Relief Requested

The Applicants are seeking a special permit to allow for the parking of up to thirty (30) cars on the property at 110 Ridgewood. According to a memo submitted by the applicant, this property is used as a parking facility Friday through Sunday, from Memorial Day weekend to Labor Day weekend, along with Columbus Day weekend. At other times, the property is used by Buckler Towing.

Because of the location of the subject property, the requested relief relates to several sections of the Zoning Ordinance (Transportation Hub District, Hyannis Village Zoning District General Provisions, Well Protection Overlay District, Special Permit Provisions), along with the Downtown Hyannis Design and Infrastructure Plan. *Staff comments are italicized below.*

Transportation Hub District

The applicant has applied for a Special Permit pursuant to Section 240-24.1.9.B.(1) Transportation Hub District; Parking facilities within the WP Overlay District. Parking facilities within the WP overlay are allowed with the granting of a Special Permit by the Planning Board subject to the considerations below.

In determining whether to grant a special permit within the WP Overlay District, the Planning Board shall consider the following factors:

(a) The nature and extent of the risk of contamination to the proposed well that will result from the grant of the special permit;

A memo provided by the Applicant suggests the risk of contamination is nominal as evidenced by fourteen years of use without incident

(b) The nature and degree to which the proposal eliminates existing threats to the public water supply, including on-site and off-site mitigation;

Application materials indicate there are no site changes or use changes for the site.

(c) The overall effectiveness of existing land uses and/or protective measures on the public water supply well; and

The Applicant memo indicates the parking spaces already exist and for most of the year the property is occupied by Buckler Towing, and granting of denying the permit would not affect this criterion positively or negatively.

(d) Whether granting the special permit will accommodate an overriding community interest.

The applicant states the proposal "accommodates an overriding community interest by removing cars looking for parking in downtown Hyannis during peak demand periods and parking them outside the area." The Board should also consider whether a surface parking lot located outside of the core of Downtown Hyannis relieves demand for surface parking within the core of Downtown Hyannis.

Hyannis Village Zoning District General Provisions

Because the property is located within the Hyannis Village Zoning District, the proposal is subject to the provisions of 240-24-1-2, including the requirement that developments meet one or more of the following criteria:

- (a) The development provides for or supports mixed use development where appropriate;
- (b) The development maintains or improves pedestrian access and outdoor public spaces;
- (c) The development contributes to the historic and maritime character of the Hyannis Village area;
- (d) The development eliminates or minimizes curb cuts and driveways on Route 28 and Barnstable Road:
- (e) The development provides or preserves views from public ways and spaces to the waterfront and provides or preserves public access to the waterfront;

- (f) The development provides for or contributes to alternative transportation or travel demand management; and/or
- (g) The development provides workforce housing where appropriate and provides an appropriate mix of affordability levels.

The Applicant's memo suggests that the proposal meets criterion **f** (The development provides for or contributes to alternative transportation or travel demand management), stating the parking facility removes cars from downtown and provides parking spaces outside of the congested area. The memo states "Providing these spaces away from downtown will help reduce cars circling the area looking for parking and will improve travel demand management."

This parking facility is believed to operate as overflow for another parking facility on Ocean Street, meaning vehicles must travel into the core of Downtown Hyannis before they are driven to 100 Ridgewood for extended parking. The Board should consider whether this operation is consistent with the criterion (f).

Well Protection Overlay District

The property is also located within a Well Protection Overlay District. The purpose of Well Protection Overlay Districts and Groundwater Protection Overlay Districts is "to protect the public health, safety, and welfare by encouraging nonhazardous, compatible land uses within groundwater recharge areas." The boundaries of the Well Protection Overlay District are based on a five-year time of travel zone to existing, proven future and potential future public supply wells.

Special Permit Provisions

Section 125 of the Zoning Ordinance provides for Standards for granting special permits throughout Barnstable, which include the following considerations:

(a) Whether or not the application falls within the category specifically excepted by this chapter.

The request to operate a paid parking facility falls within a category specifically excepted in the ordnance for the granting of a special permit; the applicant seeks a Special Permit under Section 240-24.1.9.B. (1) for a parking facility within the WP Overlay District.

(b) An evaluation of all the evidence presented at the public hearing by the petitioner and interested parties as it relates to the fulfillment of the spirit and intent of this chapter without substantial detriment to the public good or the neighborhood affected.

The Applicant memo states there have been no complaints as a result of the Applicant's use of the property over the last 14 years.

(c) A site plan has been reviewed and found approvable in accordance with Article $\underline{\textbf{IX}}$ [Site Plan Review herein subject only to the issuance of a special permit.

Building Commissioner Brian Florence determined in a letter dated April 13, 2020 that "the use of 110 Ridgewood Ave. as a parking lot is of no significant detriment to the achievement of any of the purposes set forth in 240-99 [Site Plan Review, Purpose] as the use of the property historically has been for parking motor vehicles." The letter is conditioned on the granting of a Special Permit by the Planning Board.

<u>Downtown Hyannis Design and Infrastructure Plan</u>

Section 240-24.1.2.E of the Hyannis Village Zoning Districts General provisions requires the Planning Board to find the that the issuance of a special permit is consistent with the Design and Infrastructure Plan (DIP). The DIP is a reference manual for developers, designers, town boards, and officials to guide improvements to private properties and public infrastructure in downtown Hyannis, intended to encourage a more livable, mixed-use environment downtown while also balancing human and natural systems.

The applicant's memo suggests the proposal is consistent with the DIP in that it moves cars out of the Downtown Hyannis/harbor front area during periods of peak demand for parking in those areas. This parking facility is believed to operate as overflow for another parking facility on Ocean Street, meaning vehicles must travel into the core of Downtown Hyannis before they are driven to 100 Ridgewood for extended parking. The Board should consider whether this operation is consistent with the Goals of the DIP.

Due to the parking facility's relation to providing overflow parking for visitors to Hyannis, the Board should also consider whether the proposal is consistent with economic and cultural development strategies in the DIP.

Staff Comments

Unlike other parking facilities permitted by special permit within the Transportation Hub District, the proposed parking facility at 110 Ridgewood does not include protective bollards, curb stops on non-paved surfaces, signage, fencing, installation of upgraded subgrade drainage structures, perimeter landscaping, and lighting and security cameras. However, unlike other parking facilities, which are open to the public, it is believed the facility at 110 Ridgewood is not open to the general public but instead operates in relation with other facilities in Downtown Hyannis. The Board may request additional information on how the facility operates and consider conditions that limit use of the parking facility to employees of Monika I. Atsalis and/or HMI Parking Services, LLC

Proposed Special Permit Findings

For Special Permits of this type, the Board is required to make general findings pursuant to § 240-125(C), §240-24.1.9.D, and §240-24.1.2.E(1). The Board should review the evidence presented by the Applicant, staff, and members of the public and, after weighing such evidence, is encouraged to articulate if and how the evidence contributes to each of the required findings.

- 1. Monika I. Atsalis and/or HMI Parking Services, LLC. is seeking a Special Permit to allow a parking facility at 110 Ridgewood Avenue, Hyannis.
- 2. The Subject property is addressed 110 Ridgewood Avenue, Hyannis Map 328, Parcel 215, a 1.72 acre lot located in the Transportation Hub District (TD) and Well Protection Overlay District (WP).
- 3. The request to operate a parking facility falls within a category specifically excepted in the ordnance for the granting of a special permit; the applicant seeks a Special Permit under Section 240-24.1.9.B. (1) for parking facility within the WP Overlay District.
- 4. On April 13, 2020, Building Commissioner Brian Florence issued a determination that "the use of 110 Ridgewood Av, as a parking lot is of no significant detriment to the achievement of any of the purposes set forth in Section 240-99 [Site Plan Review, Purpose] as the use of the property has been for the purpose of parking motor vehicles."

- 5. The property at 110 Ridgewood Avenue is owned by Charles W. Buckler and Elaine F. Buckler, Trustees of The 100 Ridgewood-Elliott Nominee Trust, who have supplied authorization for Monika I. Atsalis and/or HMI Parking Services, LLC. to file an application for use of the property for parking cars.
- 6. The proposal meets the special permit granting criteria of 240-24.1.2 E (1) (f) as the proposed parking facility contributes to travel demand management by providing parking outside the core of Downtown Hyannis.
- 7. The proposal is generally consistent the Downtown Hyannis Design and Infrastructure Plan's strategies for Economic and Cultural Development.
- 8. After an evaluation of the evidence presented, the proposal fulfills the spirit and intent of the Zoning Ordinance and would not represent a detriment to the public good or the neighborhood affected.

Section 240-24.1.D(1)

- 9. The nature and extent of the risk of contamination to the proposed well that will result from the grant of the special permit is unchanged from existing conditions
- 10. The nature and degree to which the proposal eliminates existing threats to the public water supply, is neutral with proposed site changes.
- 11. The overall effectiveness of existing land uses and/or protective measures on the public water supply well are unchanged as parking spaces already exist, and granting or denying the permit would not affect this criterion positively or negatively.
- 12. Granting the special permit may accommodate an overriding community interest by locating a surface parking lot outside of the core of Downtown Hyannis.

Suggested Conditions

Should the Board find to grant the Special Permit No. 2020-02, it may wish to consider the following conditions:

- 1. This Special Permit is granted to Monika I. Atsalis and/or HMI Parking Services, LLC to allow for the operation of a parking facility for up to thirty (30) cars.
- 2. The total number of permitted parking spaces for this parking facility shall be 30.
- 3. The subject property shall be improved and parking shall be located as shown on the plan entitled "Partial Existing Conditions Plan" for Project "110 Ridgewood Avenue, Hyannis, MA", Sheet EC1.0 Dated September 1, 2015 as drawn and stamped by Shane M. Mallon, PLS, of Baxter Nye Engineering and Surveying for Demetrius Atsalis, P.O. Box 283, West Hyannisport, MA 02672.
- 4. The conditions of the April 13, 2020 determination for the Building Commissioner regarding Site Plan Review shall be incorporated as conditions of this Special Permit.
- 5. Operation of the parking lot shall be subject to approval of a license from the Town Manager's Office.
- 6. The parking facility shall be operated by Monika I. Atsalis and/or HMI Parking Services, LLC. Only employees of Monika I. Atsalis and/or HMI Parking Services, LLC shall be permitted on-site, and the facility shall not be open to the general public.
- 7. This permit must be exercised within 2-years from the date it is filed with the Town Clerk's Office.
- 8. This permit shall be recorded at the Barnstable County Registry of Deeds and copies submitted to the Planning Board and Building Division prior to commencement of the use.

Town of Barnstable Planning and Development Department Staff Report Special Permit No. 2020-02 - Atsalis/HMI

Copies: Applicant (c/o Attorney John Kenney)

Attachments: Application

Assessor's Record & Aerial Photo

Applicant Memo



20 MAY 27 P3:06

Town of Barnstable **Planning Board**

Application for a Special Permit
Hyannis Village Zoning Districts
LL JUN U 1 ZUZU E
For office use only: Special Permit #
The undersigned hereby applies to the Planning Board of the Town of Barnstable for a Special Permit, in the manner and for the reasons set forth:
Applicant Name ¹ : Monika I. Atsalis and/or HMI Parking Services, LLC Phone: 774-487-0354
Applicant Address: 170 Toby Way, W. Hyannisport, MA 02672
Property Location: 110 Ridgewood Avenue, Hyannis, MA
Property Owner: Charles W. Buckler and Elaine F. Buckler, Trustees of
The 100 Ridgewood-Elliott Nominee Trust Phone: 508-775-3443
Address of Owner: 181 Elliott Road, Centerville, MA 02632
Ctf. of Title 202410 Land Court Plan 15617B Deed Recording: Book 27838, Page 251 Plan Recording: Plan Book 484, Page 41
If applicant differs from owner, state nature of interest: ² Tenant – letter of authorization attached
Assessor's Map / Parcel Number: 328/215 Zoning District:TD
Number of Years Owned: 31 + Groundwater Overlay District: WP
Special Permit Requested ³ : Section 240-24.1.9 B. (1) Transportation HUB District – Parking
facilities within the WP Overlay District.
Description of Activity / Reason for Request: Applicant is seeking a Special Permit to allow for the
parking of up to thirty (30) cars on the property at 110 Ridgewood Avenue. The property is
located in the WP Overlay District.
Description of Construction Activity (if applicable): N/A
Attach additional sheet if necessary

The Applicant Name will be the entity to which the special permit will be issued to.

If the applicant differs from the owner, the applicant will be required to submit one original notarized letter 2 authorizing the application, a copy of an executed purchase & sale agreement or lease, or other documents to prove standing and interest in the property.

³ Cite Section(s) & Title(s) from the Zoning Ordinance

Planning Board Application for Special Permit - Page 2

	Development – Number of Buildings: sq.ft. Present Use(s): Commercial	1 Existing Gross Floor Area:
•	Development – Number of Buildings:sq. ft. Proposed Use(s):	N/A Existing Gross Floor Area:
	Number: See letter attached Date A Date A Date I Da	approved: April 13, 2020 riew is required prior to applying to the Planning Board.
		opriateness, Certificate of Non-applicability, or annis Main Street Waterfront Historic District
No [X]	bject to the jurisdiction of the Conservation bject to approval by the Board of Health	
No [X]	oject to an application to the Zoning Board	
The following info	하이트 아이 아이들이 얼마나 아이지 않는데 아이지 아이들이 되는데 하는데 되는데 하는데 하지만 하는데 하는데 아이들이 되는데 하는데 하는데 하는데 하는데 하는데 하는데 하는데 하는데 하는데 하	ation at the time of filing, failure to do so may result in
•	Three (3) copies of the completed applicati	on form, each with original signatures.
		property survey (plot plan) and (1) reduced copy (8 ½" s of the land, all wetlands, water bodies, surrounding overments on the land.
	Review Committee (if applicable), and bui (1) reduced copy (8 ½" x 11" or 11" x 17")	ment plan, as found approvable by the Site Plan ding elevations and layout as may be required plus one of each drawing. These plans must show the exact alterations on the land and to the structures.
	In addition, "pdf" electronic copies of all p electronic file of all plans (format AutoCac developments. Electronic and pdf's can be art.traczyk@town.barnstable.ma.us.	olans and materials is requested as well as all an l.dwg, AutoCad.dxf, or Microstation.dgn) for large submitted by disks or e-mailed to
		rting documents to assist the Board in making its nust be submitted eight days prior to the public hearing
Signature:	Applicant's or Representative's Signature	Date: 5/27/2020
E-mail Address:	john@jwkesq.com	
Mailing Address:	1550 Falmouth Road, Suite 12 Centerville, MA 02632	Phone: <u>508-771-9300</u> Fax No: 508-775-6029

⁴ Note: All correspondence on this application will be processed through the Representative named at that address and phone number provided. Except for Λttorneys, if the Representative differs from the Applicant/Owner, a letter authorizing the Representative to act on behalf of the Λpplicant/Owner shall be required.

LETTER OF AUTHORIZATION

I, Charles Buckler on behalf of myself and Elaine F. Buckler, as Trustees of The 100 Ridgewood-Elliott Nominee Trust, owners of the property located at 110 Ridgewood Avenue, Hyannis, Massachusetts 02601, hereby authorize Monika I. Atsalis and/or HMI Parking Services, Inc., to apply for a special permit from the Town of Barnstable Zoning Board of Appeals to use the above-referenced property for parking cars.

Signed this 10 day of MANGH, 2020.

The 100 Ridgewood-Elliott Nominee Trust

Charles Buckler, Trustee



Town of Barnstable Site Plan Review

200 Main Street, Hyannis, MA 02601

www.town.barnstable.ma.us
Office: 508-862-4679



April 13, 2020

Law Offices of John Kenney Suite 12 1550 Falmouth Rd Centerville, MA -2632

RE:

HMI Parking Services Inc.

110 Ridgewood Ave., Hyannis

Map/Parcel: 328/215

Dear Attorney Kenney,

Please be advised that the Building Commissioner has determined that the use of 110 Ridgewood Ave. as a parking lot is of no significant detriment to the achievement of any of the purposes set forth in § 240-99 as the use of the property historically has been for the purpose of parking motor vehicles.

This letter is issued provided that a special permit is first obtained from the Planning Board subject to the provisions of § 240-125C herein and; That the parking plan (site plan) on file with the licensing authority is maintained as the official parking plan. Should the ZBA require configuration changes to plan on file then site plan approval may be required.

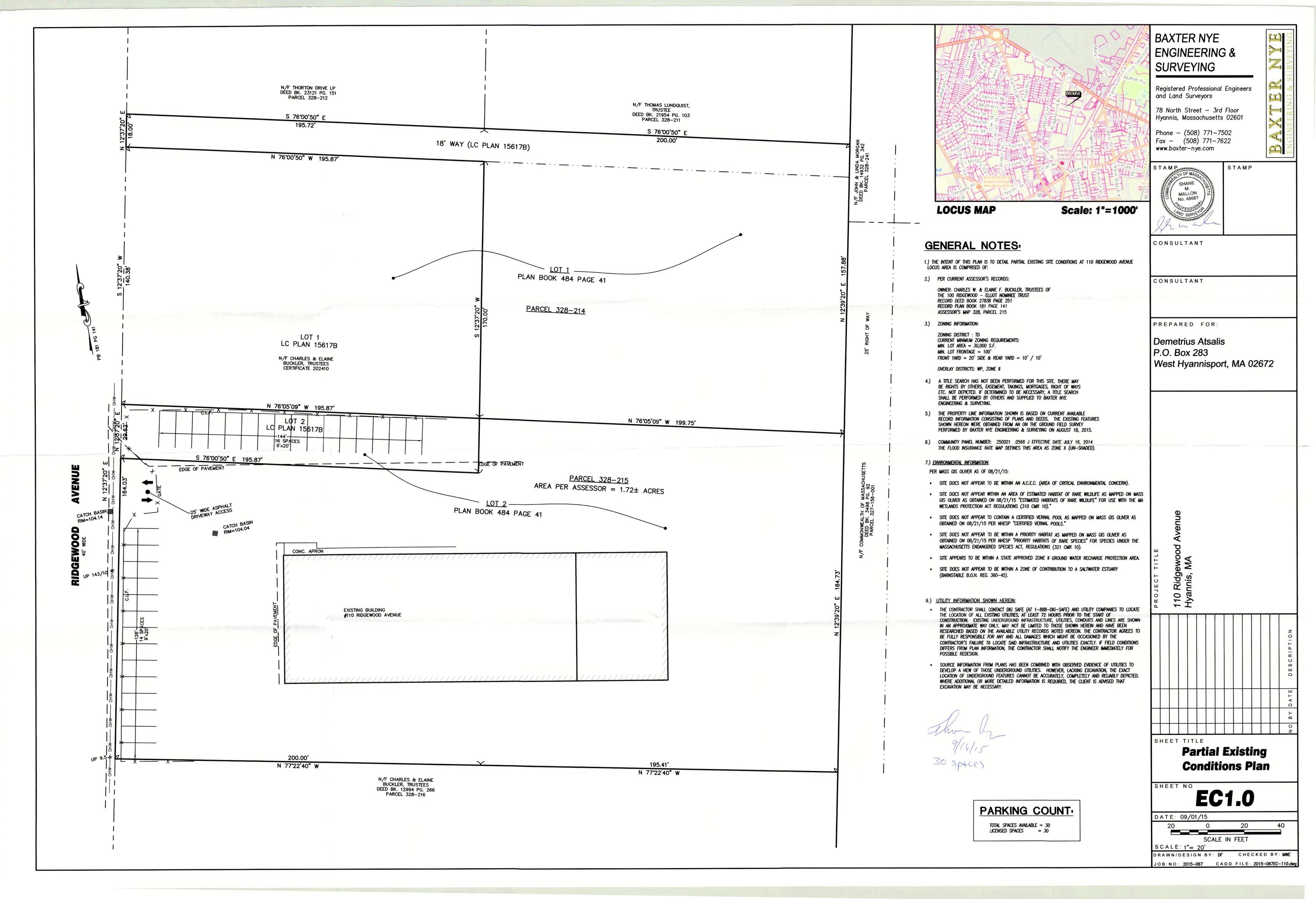
Applicant must obtain all other applicable permits, licenses and approvals required.

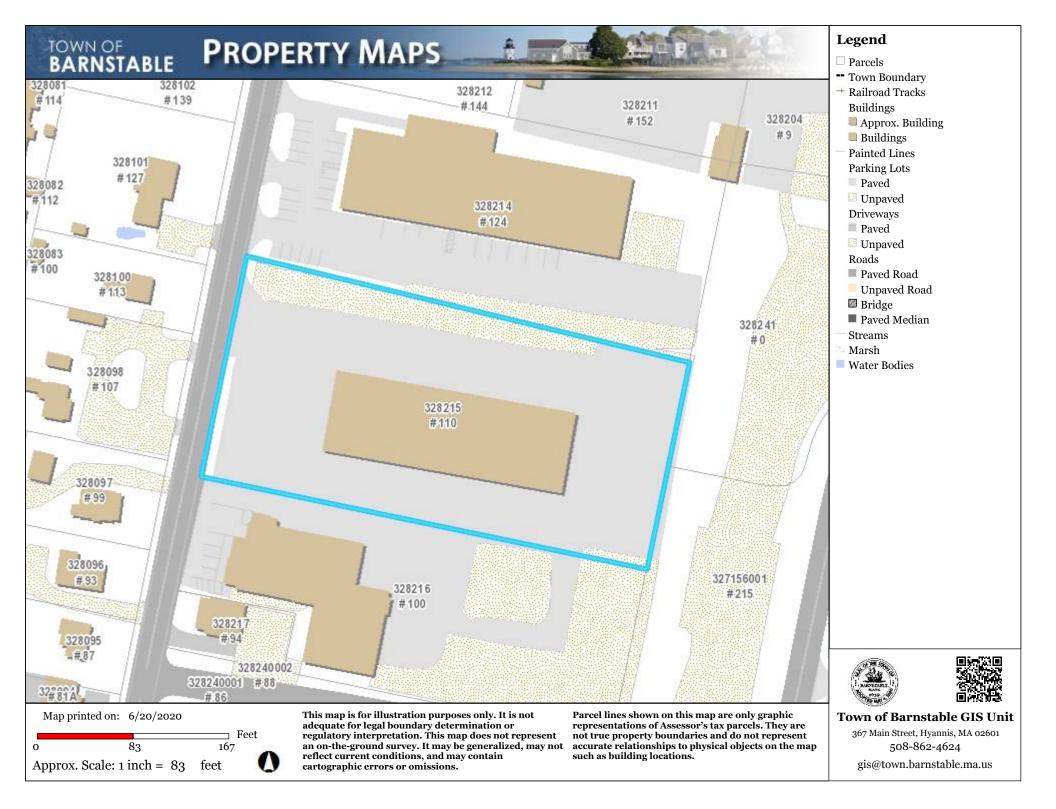
Sincerely,

Brian Florence, CBO

Chairman

Cc: Site Plan Review Committee





)-19 in the Town of Barnstable, please visit

240 Shares	Share	Tweet	

Property Display

328 / 215/ - Use Code: 3300

Owner Information



Map/Block/Lot: 328 / 215/

Property Address

110 RIDGEWOOD AVENUE

Village: Hyannis

Town Sewer At Address: Active

GIS Zoning Value: TD
Owner Name as of 1/1/19:

BUCKLER, CHARLES W & ELAINE F TRS

181 ELLIOTT ROAD

CENTERVILLE, MA. 02632

Co-Owner Name

100 RIDGEWOOD-ELLIOTT NOM TRUST

Assessed Values



	Appraised Value	Assessed Value
Building Value	\$ 450,800	\$ 450,800
Extra Features	\$ 700	\$ 700

 - \$ 737,800 - \$ 738,700 - \$ 576,400 - \$ 713,800

Town of Barnstable - Assessing Division -		
\$ 18,600	\$ 18,600	
\$ 293,300	\$ 293,300	
\$ 763,400	\$ 763,400	
	\$ 18,600 \$ 293,300	

Tax Information	•
Hyannis FD Tax (Commercial)	\$ 3,549.81
Hyannis FD Tax (Residential)	\$ 0
Community Preservation Act Tax	\$ 194.90
Town Tax (Commercial)	\$ 6,496.53
Town Tax (Residential)	\$ 0
	\$ 10,241.24

Sale Date	Book/Page:	Sale Price:
2013-11-22	27838/ 251	\$1
1989-02-13	6627/ 177	\$1
1976-03-30	2316/301	\$0
	2013-11-22 1989-02-13	2013-11-22 27838/ 251 1989-02-13 6627/ 177

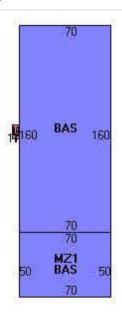


Photos

Sales History

(https://townofbarnstable.us/propertyimages/00/29/31/18.jpg)

Sketches	∀



AsBuilt Card N/A

B2N BAS	Barn-any 2nd story area First Floor, Living Area	FPC FTS	Open Porch Concrete Floor Third Story Living Area (Finished)	REF SOL	Reference Only Solarium
BMT	Basement Area (Unfinished)		Second Story Living Area (Finished)	SPE	Pool Enclosure
BRN	Barn	GAR	Garage	TQS	Three Quarters Story (Finished)
CAN	Canopy	GAZ	Gazebo	UAT	Attic Area (Unfinished)
CLP	Loading Platform	GRN	Greenhouse	UHS	Half Story (Unfinished)
FAT	Attic Area (Finished)	GXT	Garage Extension Front	UST	Utility Area (Unfinished)
FCP	Carport	KEN	Kennel	UTQ	Three Quarters Story (Unfinished)
FEP	Enclosed Porch	MZ1	Mezzanine, Unfinished	UUA	Unfinished Utility Attic
FHS	Half Story (Finished)	PRG	Pergola	UUS	Full Upper 2nd Story (Unfinished)
FOP	Open or Screened in Porch	PRT	Portico	WDK	Wood Deck
		PTO	Patio		

Construction Details



Building		Details		Land	
Building value	\$ 450,800	Bedrooms	00	USE CODE	3300
Replacement Cost	\$693,555	Bathrooms	0 Full-0 Half	Lot Size (Acres)	1.72
Model	Commercial	Total Rooms		Appraised Value	\$ 293,300
Style	Pre-Eng Warehs	Heat Fuel	Gas	Assessed Value	\$ 293,300
Grade	Average	Heat Type	Hot Air-No Duc		
Year Built	1974	AC Type	None		
Effective depreciation	35	Interior Floors	Concr Finished		
Stories	1	Interior Walls	Drywall		
Living Area sq/ft	14,700	Exterior Walls	Pre-finsh Metl		
Gross Area sq/ft	18,266	Roof Structure	Gable/Hip		
		Roof Cover	Metal/Tin		

Outbuildings and Extra Features				
Code	Description	Units/SQ ft	Appraised Value	Assessed Value
LTHL	Halide Light Flxture	2	\$ 1,000	\$ 1,000
PAV1	PAVING-ASPHALT	8000	\$ 10,400	\$ 10,400
FNC3	FENCE-6' CHAIN w rails	900	\$ 6,300	\$ 6,300
RFCC	Reinforced Concrete	126	\$ 900	\$ 900
UST	Utility Storage- attached	66	\$ 700	\$ 700

Town of Barnstable 2020 (/index.asp)

Town Records Access Officer

Ann Quirk

<u>Public Records Request Form (/Departments/TownClerk/pageview.asp?file=Office Information/Public-Records-Request.html&title=Public%20Records%20Request&exp=Office Information)</u>

P 508-862-4044

F 508-790-6326

Contact

Town Hall

367 Main Street

Hyannis MA 02601

508-862-4956

M-F 8:30 a.m. to 4:30 p.m.

Email Us (https://tobweb.town.barnstable.ma.us/townmeganet/telephone-directory.aspx)

Social Media

Facebook (https://www.facebook.com/townofbarnstable/?fref=ts)

▼ Twitter (https://twitter.com/BarnstableMA)

Quick Links

Departments (/Departments.asp)

Boards and Committees (/BoardsCommittees.asp)

Calendar (/calendar.asp)

Property Look up (/Departments/Assessing/Property Values/Property-Look-Up.asp)

Employment (/Departments/HumanResources/pageview.asp?file=Employment/Barnstable-Employment-

<u>Opportunities.html&title=Barnstable%20Employment%20Opportunities&exp=Employment)</u> <u>Contact Us (https://tobweb.town.barnstable.ma.us/townmeganet/telephone-directory.aspx)</u>

MEMORANDUM

TO:

Barnstable Planning Board

FROM:

John W. Kenney, Esq.

APPEAL NO.:

2020-02

HEARING DATE:

June 22, 2020

APPLICANTS:

Monika I. Atsalis and/or HMI Parking Service, LLC

PROPERTY:

110 Ridgewood Avenue, Hyannis, Massachusetts 02601

ASSESSOR'S MAP:

Map 328, Parcel 215

LOT SIZE:

1.72 acres

ZONING DISTRICT:

Transportation Hub ("TD") District

GROUNDWATER

OVERLAY

DISTRICT:

WP – Wellhead Protection Overlay District

RELIEF REQUESTED:

Applicants are seeking a Special Permit pursuant to Section

240-24.1.9B.(1) Transportation Hub District – Parking

facilities within the WP Overlay District.

BACKGROUND

The subject property is located at 110 Ridgewood Avenue, Hyannis, Massachusetts. The property is shown as Parcel 215 on Town of Barnstable Assessor's Map 328, a copy of which is attached hereto as **Exhibit A** for your review.

The Applicant, Monika I. Atsalis, President of HMI Parking Services, LLC, has been leasing the property as part of a car parking business for approximately the last fourteen (14) years. As part of the Town of Barnstable's continued review of parking facilities, the Applicant was informed this year that a special permit is required for use of the lot for parking.

The subject property is located in the Transportation Hub (TD) Zoning District. It is located in the Wellhead Protection Overlay District. It is connected to municipal sewer.

DESCRIPTION OF PROPOSED PROJECT

Applicants are seeking a Special Permit pursuant to Section 240-24.1.9 B.(1) of the Town of Barnstable Zoning Ordinance to allow for the continued use of the property as a parking facility for up to thirty (30) cars. The Applicant uses the property Friday through Sunday from Memorial Day weekend to Labor Day weekend. The property is sometimes used on Columbus Day weekend if required. The subject lot contains 1.72 acres. The parking spaces are all paved spaces.

ZONING BACKGROUND

In 2005, the Town of Barnstable adopted the Hyannis Village Zoning Districts ("HVZD"). Section 240-24.1.2 E. of the Zoning Ordinance names the Planning Board as the special permit granting authority for projects with the HVZD.

The property is located within the HVZD in the Transportation Hub District. Section 140-24.1.9 sets forth the zoning regulations for the Transportation Hub District ("TD" District). Subsection B of said section allows parking facilities within the WP Overlay District portion of the TD District provided a special permit is first obtained.

SPECIAL PERMIT CONDITIONS AND ARGUMENT

As noted above, Section 240-24.1.2 E. of the Zoning Ordinance designates the Planning Board as the special permit granting authority for projects within the HVZD. This

section instructs the Planning Board to make a finding that the issuance of a special permit is consistent with the Design and Infrastructure Plan; that it meets one or more of seven (7) criteria set forth in Section 240-24.1.2 E.; that the project meets the criteria set forth in Section 240-125C of the Zoning Ordinance; and that the project meets the individual district regulations special permit criteria.

The Downtown Hyannis Design & Infrastructure Plan identifies parking as one of Hyannis' greatest weaknesses (Introduction – Section C. Community Process and Input – page 5 of the Hyannis Design & Infrastructure Plan ("DIP")). The same section recommends "more/improved enforcement and coordination of parking."

Section VIII of the DIP recommends the sharing of parking spaces dedicated for various uses based upon need (see page 22 of the DIP).

The Applicant's project is consistent with the DIP in that it moves cars out of the downtown Hyannis/harborfront area during the periods of peak demand for parking spaces in those areas. The Applicant shares the use of up to 30 spaces on the Buckler's Towing lot. The Applicant's time of need is from Friday through Sunday, a period when Buckler's does not need the spaces.

Attached hereto as **Exhibit B** is a copy of Section 240-21.1.2 E. of the Zoning Ordinance showing the seven (7) criteria the Board is instructed to consider when reviewing a special permit application. Each of the criteria set forth contemplates a development. The Applicant's application does not propose any development. It is simply a shared use of existing parking spaces. No changes are proposed.

The only criteria applicable to the proposal is subsection (f). The Applicant's use contributes to travel demand management by removing cars from downtown and providing parking spaces outside the congested area. Providing these spaces away from downtown will help reduce cars circling the area looking for parking and will improve travel demand management.

Section 240-125C requires the Board find that the application for a special permit falls within a category of the Zoning Ordinance which specifically authorizes the Planning Board to grant a special permit. Further, the Board must find that the proposed project, based upon the ordinance presented, does not derogate from the spirit and intent of the Zoning Ordinance and that it is not substantially more detrimental to the public good or neighborhood affected.

Section 240-24.1.9 B. specifically authorizes the Planning Board, as the permit granting authority within the HVZD, to grant a special permit for parking facilities within the WP Overlay District.

The Applicant has been obtaining a license to use the property at 110 Ridgewood Avenue for overflow parking for the past fourteen (14) years. There have been no complaints as a result of the Applicant's use of the property. The need for a special permit was

discovered by the Town of Barnstable during a review of parking licenses, not as a result of any complaints about the Applicant's use.

The use for overflow parking does not derogate from the spirit and intent of the Zoning Ordinance. The use is a principle permitted use under said Ordinance provided a special permit is obtained.

Granting a special permit would not be substantially more detrimental to the public good or neighborhood affected. The shared use of existing parking spaces helps to relieve congestion in downtown Hyannis and provides additional parking during periods of peak demand. The use is consistent with the DIP. Further, the fact that the use has existed for fourteen years without complaint evidences the fact that the granting of the special permit would not be substantially more detrimental to the public good or neighborhood affected.

Section 240-24.1.9 D. sets fort additional criteria this Board is instructed to consider in granting a special permit in the WP Overlay District. A copy of this section of the Zoning Ordinance is attached hereto as **Exhibit C**.

The Applicant's proposed use of parking up to thirty cars from Friday to Sunday during the period between Memorial Day weekend and Labor Day weekend (and occasionally Columbus Day weekend) meets these factors in that:

- (a) The nature and extent of the risk of contamination to the proposed well that will result from the grant of the special permit is nominal as evidenced by fourteen years of use without incident;
- (b) The proposal is neutral concerning elimination of existing threats to the public water supply. There are no site changes or use changes for the site;
- (c) The proposal does not change the overall effectiveness of existing land uses and/or protective measures on the public water supply as well. The parking spaces exist already and most of the year they are occupied by Buckler Towing. Granting or denying the special permit would not affect this criterion either positively or negatively; and
- (d) Granting the special permit accommodates an overriding community interest by removing cars looking for parking in downtown Hyannis during peak demand periods and parking them outside the area.

Section 240-35G contains the WP Well Protection Overlay District regulations. This section allows as a principal permitted use any use allowed in the underlying zoning district, except those specifically prohibited in Subsection G(2). The Applicant's proposed use does not fall within any of said prohibited uses and therefor it is an allowed use.

There are no proposed changes to Lot Coverage or Site Clearing. The project is simply part-time shared use of existing parking spaces. A grant, or denial, of the special permit application will have no impact on Lot Coverage or Site Clearing.

CONCLUSION

Based upon the evidence presented, it is clear that the Applicant's shared use of the existing parking spaces meets the criteria for the granting of the special permit requested. The fourteen-year history of the use without incident demonstrates the use is not a significant risk to contamination of the public water supply. It also shows that the use is not substantially more detrimental to the public good or the neighborhood affected. The fact that the use is a principle permitted use with the granting of a special permit in the TD district demonstrates that the use does not derogate from the spirit and/or intent of the Zoning Ordinance.

We respectfully request that you vote in favor of this request to grant a special permit.

Respectfully submitted,

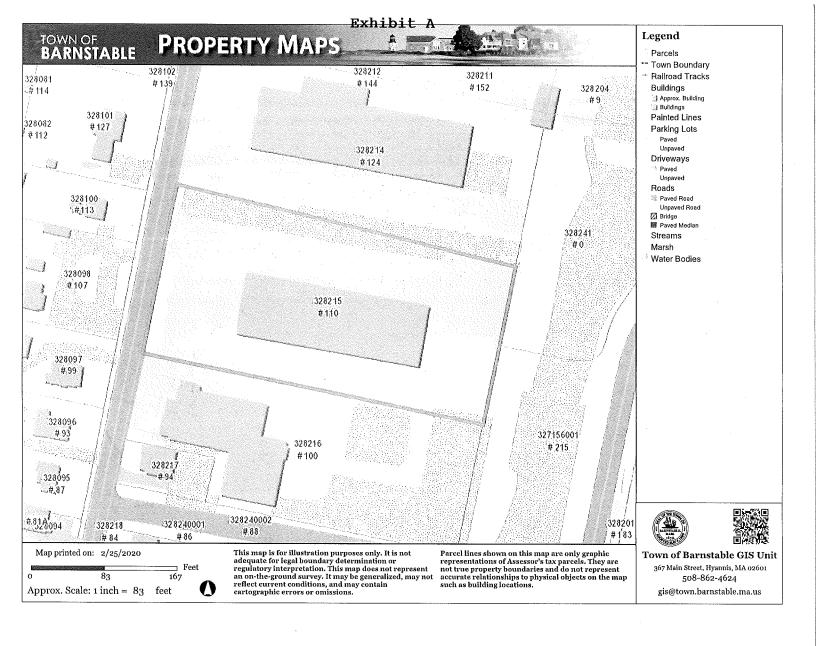
John W. Kenney

Attorney for Monika I. Atsalis and/or HMI Parking Service, LLC, Applicants

1550 Falmouth Road, Suite 12

Centerville, MA 02632

508-771-9300



standards, and with the Design and Infrastructure Plan. Refer to § 240-24.1.10 and individual district regulations below for additional site plan review standards.

- E. Special permit granting authority and special permit criteria.
 - (1) Within the Hyannis Village Zoning Districts, the Planning Board shall be the special permit granting authority. The Planning Board shall follow the criteria and procedures set forth in § 240-125C of the Barnstable Zoning Ordinance when acting on a special permit application. In addition to the criteria set forth in § 240-125, the Planning Board shall find that the issuance of the special permit is consistent with the Design and Infrastructure Plan, including the payment of applicable impact fees, and that the development meets one or more of the following criteria:
 - (a) The development provides for or supports mixed use development where appropriate;
 - (b) The development maintains or improves pedestrian access and outdoor public spaces;
 - (c) The development contributes to the historic and maritime character of the Hyannis Village area;
 - (d) The development eliminates or minimizes curb cuts and driveways on Route 28 and Barnstable Road;
 - (e) The development provides or preserves views from public ways and spaces to the waterfront and provides or preserves public access to the waterfront;
 - (f) The development provides for or contributes to alternative transportation or travel demand management; and/or
 - (g) The development provides workforce housing where appropriate and provides an appropriate mix of affordability levels.
 - (2) Refer to individual district regulations below for additional special permit criteria.
- F. Dimensional relief. Within the Hyannis Village Zoning Districts, the SPGA may provide relief from minimum lot area, minimum lot frontage, maximum building setback, minimum yard setbacks, floor area ratio limits, facade length requirements, ground floor window requirements, and through lot requirements, when such relief is necessary to ensure that a proposed development is consistent with zoning, the Design and Infrastructure Plan and/or the special permit criteria set forth above.
- G. Building expansion/repair on nonconforming lot. The expansion, repair, alteration or replacement of any legally conforming building or structure in existence as of July 14, 2005, proposed to be expanded

- D. Site development standards. In addition to the site development standards set forth in § 240-24.1.10 below, the following requirements shall apply.
 - (1) Special permit criteria. In determining whether to grant a special permit within the WP Overlay District, the SPGA shall consider the criteria set forth in § 240-24.1.2, General provisions, Subsection E, above, in addition to the following factors:
 - (a) The nature and extent of the risk of contamination to the proposed well that will result from the grant of the special permit;
 - (b) The nature and degree to which the proposal eliminates existing threats to the public water supply, including on-site and off-site mitigation;
 - (c) The overall effectiveness of existing land uses and/or protective measures on the public water supply well; and
 - (d) Whether granting the special permit will accommodate an overriding community interest.

§ 240-24.1.9.1. GM Gateway Medical District. [Added 4-27-2017 by Order No. 2017-100]

- A. Permitted uses. The following principal and accessory uses are permitted in the GM District. Uses not expressly allowed are prohibited.
 - (1) Permitted principal uses.
 - (a) Business and professional offices.
 - (b) Banks.
 - (c) Restaurants.
 - (d) Business support services.
 - (e) Dental and medical clinics.
 - (f) Retail uses.
 - (g) Personal services.
 - (h) Mixed-use development.
 - (i) Multifamily housing totaling not more than six dwelling units per acre or 12 bedrooms per acre.
 - (2) Permitted accessory uses.
 - (a) Automated banking facilities (ATM).

MEMORANDUM

TO:

Barnstable Planning Board

FROM:

John W. Kenney, Esq.

APPEAL NO.:

2020-02

HEARING DATE:

June 22, 2020

APPLICANTS:

Monika I. Atsalis and/or HMI Parking Service, LLC

PROPERTY:

110 Ridgewood Avenue, Hyannis, Massachusetts 02601

ASSESSOR'S MAP:

Map 328, Parcel 215

LOT SIZE:

1.72 acres

ZONING DISTRICT:

Transportation Hub ("TD") District

GROUNDWATER

OVERLAY

DISTRICT:

WP – Wellhead Protection Overlay District

RELIEF REQUESTED:

Applicants are seeking a Special Permit pursuant to Section

240-24.1.9B.(1) Transportation Hub District – Parking

facilities within the WP Overlay District.

BACKGROUND

The subject property is located at 110 Ridgewood Avenue, Hyannis, Massachusetts. The property is shown as Parcel 215 on Town of Barnstable Assessor's Map 328, a copy of which is attached hereto as **Exhibit A** for your review.

The Applicant, Monika I. Atsalis, President of HMI Parking Services, LLC, has been leasing the property as part of a car parking business for approximately the last fourteen (14) years. As part of the Town of Barnstable's continued review of parking facilities, the Applicant was informed this year that a special permit is required for use of the lot for parking.

The subject property is located in the Transportation Hub (TD) Zoning District. It is located in the Wellhead Protection Overlay District. It is connected to municipal sewer.

DESCRIPTION OF PROPOSED PROJECT

Applicants are seeking a Special Permit pursuant to Section 240-24.1.9 B.(1) of the Town of Barnstable Zoning Ordinance to allow for the continued use of the property as a parking facility for up to thirty (30) cars. The Applicant uses the property Friday through Sunday from Memorial Day weekend to Labor Day weekend. The property is sometimes used on Columbus Day weekend if required. The subject lot contains 1.72 acres. The parking spaces are all paved spaces.

ZONING BACKGROUND

In 2005, the Town of Barnstable adopted the Hyannis Village Zoning Districts ("HVZD"). Section 240-24.1.2 E. of the Zoning Ordinance names the Planning Board as the special permit granting authority for projects with the HVZD.

The property is located within the HVZD in the Transportation Hub District. Section 140-24.1.9 sets forth the zoning regulations for the Transportation Hub District ("TD" District). Subsection B of said section allows parking facilities within the WP Overlay District portion of the TD District provided a special permit is first obtained.

SPECIAL PERMIT CONDITIONS AND ARGUMENT

As noted above, Section 240-24.1.2 E. of the Zoning Ordinance designates the Planning Board as the special permit granting authority for projects within the HVZD. This

section instructs the Planning Board to make a finding that the issuance of a special permit is consistent with the Design and Infrastructure Plan; that it meets one or more of seven (7) criteria set forth in Section 240-24.1.2 E.; that the project meets the criteria set forth in Section 240-125C of the Zoning Ordinance; and that the project meets the individual district regulations special permit criteria.

The Downtown Hyannis Design & Infrastructure Plan identifies parking as one of Hyannis' greatest weaknesses (Introduction – Section C. Community Process and Input – page 5 of the Hyannis Design & Infrastructure Plan ("DIP")). The same section recommends "more/improved enforcement and coordination of parking."

Section VIII of the DIP recommends the sharing of parking spaces dedicated for various uses based upon need (see page 22 of the DIP).

The Applicant's project is consistent with the DIP in that it moves cars out of the downtown Hyannis/harborfront area during the periods of peak demand for parking spaces in those areas. The Applicant shares the use of up to 30 spaces on the Buckler's Towing lot. The Applicant's time of need is from Friday through Sunday, a period when Buckler's does not need the spaces.

Attached hereto as **Exhibit B** is a copy of Section 240-21.1.2 E. of the Zoning Ordinance showing the seven (7) criteria the Board is instructed to consider when reviewing a special permit application. Each of the criteria set forth contemplates a development. The Applicant's application does not propose any development. It is simply a shared use of existing parking spaces. No changes are proposed.

The only criteria applicable to the proposal is subsection (f). The Applicant's use contributes to travel demand management by removing cars from downtown and providing parking spaces outside the congested area. Providing these spaces away from downtown will help reduce cars circling the area looking for parking and will improve travel demand management.

Section 240-125C requires the Board find that the application for a special permit falls within a category of the Zoning Ordinance which specifically authorizes the Planning Board to grant a special permit. Further, the Board must find that the proposed project, based upon the ordinance presented, does not derogate from the spirit and intent of the Zoning Ordinance and that it is not substantially more detrimental to the public good or neighborhood affected.

Section 240-24.1.9 B. specifically authorizes the Planning Board, as the permit granting authority within the HVZD, to grant a special permit for parking facilities within the WP Overlay District.

The Applicant has been obtaining a license to use the property at 110 Ridgewood Avenue for overflow parking for the past fourteen (14) years. There have been no complaints as a result of the Applicant's use of the property. The need for a special permit was

discovered by the Town of Barnstable during a review of parking licenses, not as a result of any complaints about the Applicant's use.

The use for overflow parking does not derogate from the spirit and intent of the Zoning Ordinance. The use is a principle permitted use under said Ordinance provided a special permit is obtained.

Granting a special permit would not be substantially more detrimental to the public good or neighborhood affected. The shared use of existing parking spaces helps to relieve congestion in downtown Hyannis and provides additional parking during periods of peak demand. The use is consistent with the DIP. Further, the fact that the use has existed for fourteen years without complaint evidences the fact that the granting of the special permit would not be substantially more detrimental to the public good or neighborhood affected.

Section 240-24.1.9 D. sets fort additional criteria this Board is instructed to consider in granting a special permit in the WP Overlay District. A copy of this section of the Zoning Ordinance is attached hereto as **Exhibit C**.

The Applicant's proposed use of parking up to thirty cars from Friday to Sunday during the period between Memorial Day weekend and Labor Day weekend (and occasionally Columbus Day weekend) meets these factors in that:

- (a) The nature and extent of the risk of contamination to the proposed well that will result from the grant of the special permit is nominal as evidenced by fourteen years of use without incident;
- (b) The proposal is neutral concerning elimination of existing threats to the public water supply. There are no site changes or use changes for the site;
- (c) The proposal does not change the overall effectiveness of existing land uses and/or protective measures on the public water supply as well. The parking spaces exist already and most of the year they are occupied by Buckler Towing. Granting or denying the special permit would not affect this criterion either positively or negatively; and
- (d) Granting the special permit accommodates an overriding community interest by removing cars looking for parking in downtown Hyannis during peak demand periods and parking them outside the area.

Section 240-35G contains the WP Well Protection Overlay District regulations. This section allows as a principal permitted use any use allowed in the underlying zoning district, except those specifically prohibited in Subsection G(2). The Applicant's proposed use does not fall within any of said prohibited uses and therefor it is an allowed use.

There are no proposed changes to Lot Coverage or Site Clearing. The project is simply part-time shared use of existing parking spaces. A grant, or denial, of the special permit application will have no impact on Lot Coverage or Site Clearing.

CONCLUSION

Based upon the evidence presented, it is clear that the Applicant's shared use of the existing parking spaces meets the criteria for the granting of the special permit requested. The fourteen-year history of the use without incident demonstrates the use is not a significant risk to contamination of the public water supply. It also shows that the use is not substantially more detrimental to the public good or the neighborhood affected. The fact that the use is a principle permitted use with the granting of a special permit in the TD district demonstrates that the use does not derogate from the spirit and/or intent of the Zoning Ordinance.

We respectfully request that you vote in favor of this request to grant a special permit.

Respectfully submitted,


John W. Kenney

Attorney for Monika I. Atsalis and/or HMI Parking Service, LLC, Applicants

1550 Falmouth Road, Suite 12

Centerville, MA 02632

508-771-9300



standards, and with the Design and Infrastructure Plan. Refer to § 240-24.1.10 and individual district regulations below for additional site plan review standards.

- E. Special permit granting authority and special permit criteria.
 - (1) Within the Hyannis Village Zoning Districts, the Planning Board shall be the special permit granting authority. The Planning Board shall follow the criteria and procedures set forth in § 240-125C of the Barnstable Zoning Ordinance when acting on a special permit application. In addition to the criteria set forth in § 240-125, the Planning Board shall find that the issuance of the special permit is consistent with the Design and Infrastructure Plan, including the payment of applicable impact fees, and that the development meets one or more of the following criteria:
 - (a) The development provides for or supports mixed use development where appropriate;
 - (b) The development maintains or improves pedestrian access and outdoor public spaces;
 - (c) The development contributes to the historic and maritime character of the Hyannis Village area;
 - (d) The development eliminates or minimizes curb cuts and driveways on Route 28 and Barnstable Road;
 - (e) The development provides or preserves views from public ways and spaces to the waterfront and provides or preserves public access to the waterfront;
 - (f) The development provides for or contributes to alternative transportation or travel demand management; and/or
 - (g) The development provides workforce housing where appropriate and provides an appropriate mix of affordability levels.
 - (2) Refer to individual district regulations below for additional special permit criteria.
- F. Dimensional relief. Within the Hyannis Village Zoning Districts, the SPGA may provide relief from minimum lot area, minimum lot frontage, maximum building setback, minimum yard setbacks, floor area ratio limits, facade length requirements, ground floor window requirements, and through lot requirements, when such relief is necessary to ensure that a proposed development is consistent with zoning, the Design and Infrastructure Plan and/or the special permit criteria set forth above.
- G. Building expansion/repair on nonconforming lot. The expansion, repair, alteration or replacement of any legally conforming building or structure in existence as of July 14, 2005, proposed to be expanded

- D. Site development standards. In addition to the site development standards set forth in § 240-24.1.10 below, the following requirements shall apply.
 - (1) Special permit criteria. In determining whether to grant a special permit within the WP Overlay District, the SPGA shall consider the criteria set forth in § 240-24.1.2, General provisions, Subsection E, above, in addition to the following factors:
 - (a) The nature and extent of the risk of contamination to the proposed well that will result from the grant of the special permit;
 - (b) The nature and degree to which the proposal eliminates existing threats to the public water supply, including on-site and off-site mitigation;
 - (c) The overall effectiveness of existing land uses and/or protective measures on the public water supply well; and
 - (d) Whether granting the special permit will accommodate an overriding community interest.

§ 240-24.1.9.1. GM Gateway Medical District. [Added 4-27-2017 by Order No. 2017-100]

- A. Permitted uses. The following principal and accessory uses are permitted in the GM District. Uses not expressly allowed are prohibited.
 - (1) Permitted principal uses.
 - (a) Business and professional offices.
 - (b) Banks.
 - (c) Restaurants.
 - (d) Business support services.
 - (e) Dental and medical clinics.
 - (f) Retail uses.
 - (g) Personal services.
 - (h) Mixed-use development.
 - (i) Multifamily housing totaling not more than six dwelling units per acre or 12 bedrooms per acre.
 - (2) Permitted accessory uses.
 - (a) Automated banking facilities (ATM).